## **Hannah Elliott**

From: Sent: To: Subject: Attachments: Katie McDonald Wednesday, July 9, 2025 1:12 PM Hannah Elliott Fw: Updated Mueller Tentative Map 1620 7-9 Tentative Map.pdf Exhibit 1

Received by CCCD 7/9/2025 prior to hearing

From: Jordan Fletcher <jordanfletcher60@yahoo.com>
Sent: Wednesday, July 9, 2025 1:01 PM
To: Katie McDonald <Katie.McDonald@crookcountyor.gov>
Subject: Updated Mueller Tentative Map

Hi Katie,

I have attached an updated version of the tentative map for Mueller. It shows the bus turnout, the easement instruments we discussed and the road design for 21-99 PADT. I will bring extra copies to the meeting this afternoon. Please let me know if there is any other information you will need from us for the meeting.

Thanks,

Jordan Fletcher Kelso Land Surveying, LLC. 765 NW Third Street Prineville, OR 97754 (510) 846-5536 [CAUTION:This email originated from outside of the organization. DO NOT CLICK LINKS or open attachments unless you recognize the sender and know the content is safe]

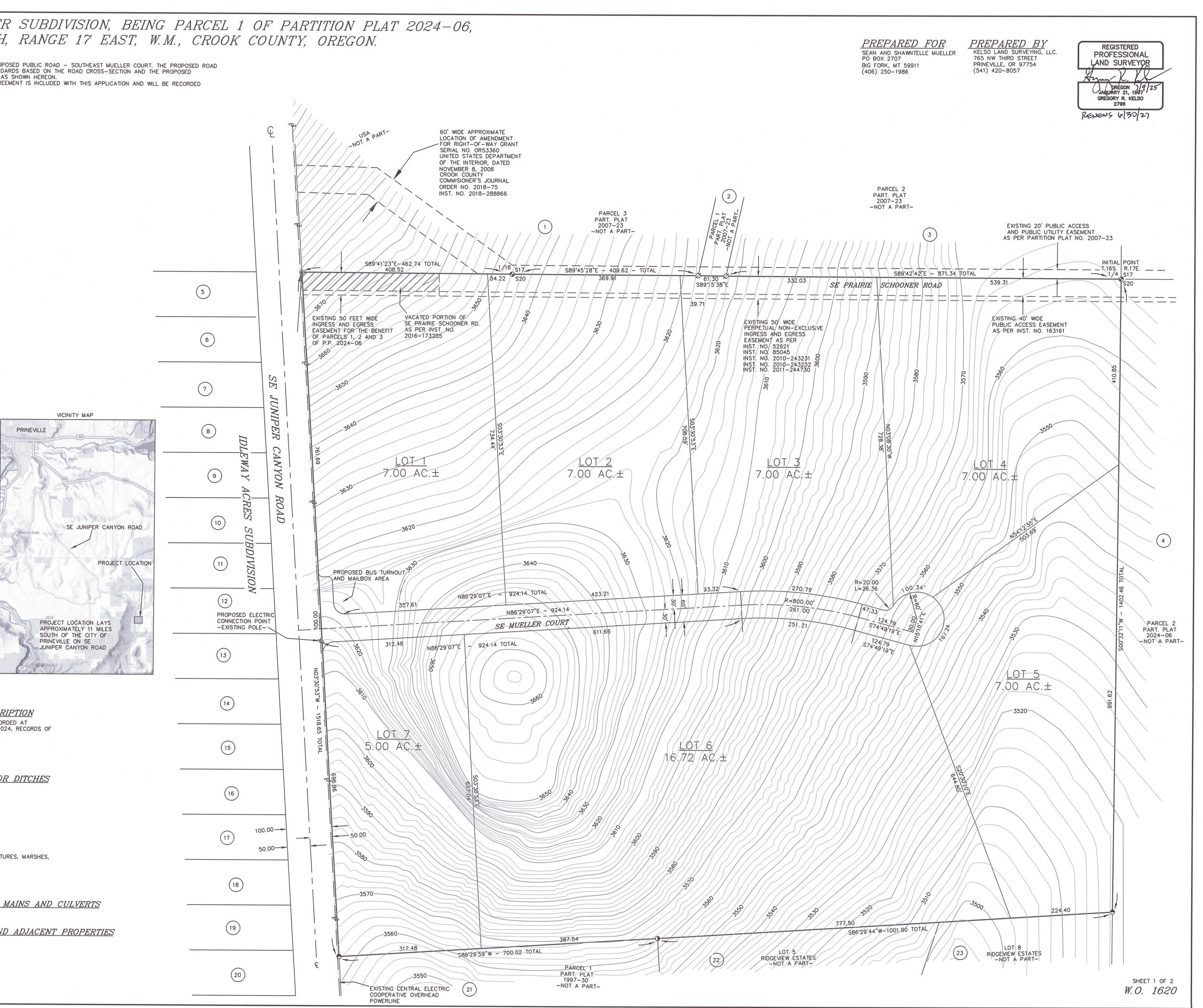
## TENTATIVE PLAN FOR THE PROPOSED MUELLER SUBDIVISION, BEING PARCEL 1 OF PARTITION PLAT 2024-06, LOCATED IN SECTION 20, TOWNSHIP 16 SOUTH, RANGE 17 EAST, W.M., CROOK COUNTY, OREGON. W.O. 1620 <u>ACCESS</u> EACH LOT WOLL BE SERVED BY THE PROPOSED PUBLIC ROAD - SOUTHEAST MUELLER COURT. THE PROPOSED ROAD

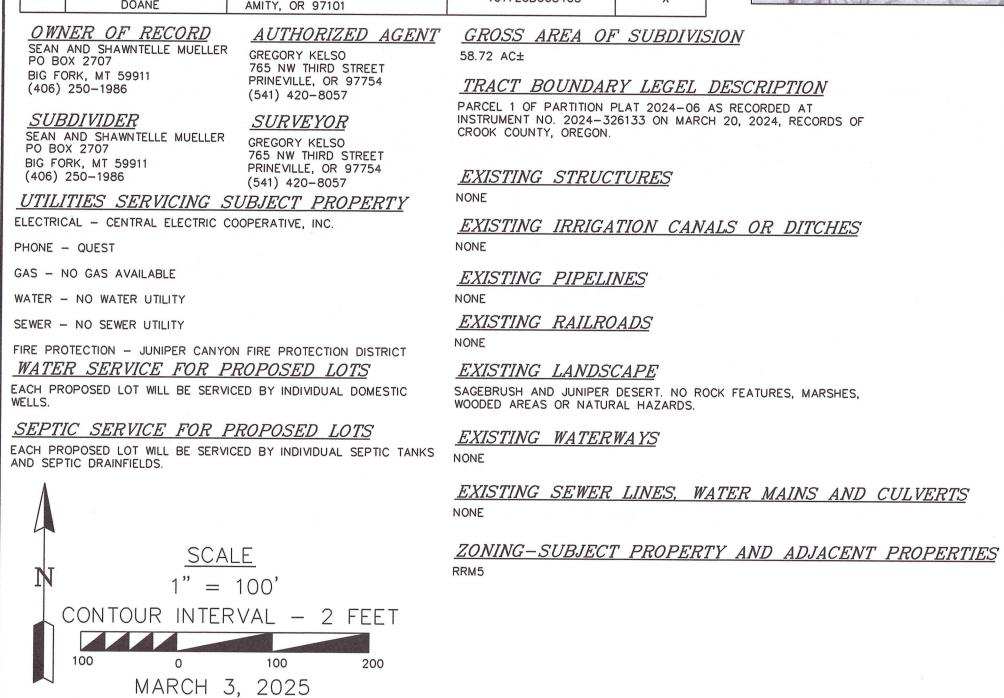
LEGEND

- SET 5/8" X 30" LONG IRON ROD WITH YELLOW PLASTIC CAP STAMPED "KELSO LS2796".
- FOUND 5/8" IRON ROD WITH YELLOW PLASTIC CAP STAMPED "AS&E" AS PER C.S. 1018 BY DAVID B. ARMSTRONG, LS 1026, RECORDED JANUARY 18, 1989.
- FOUND 5/8" IRON ROD WITH YELLOW PLASTIC CAP STAMPED "ARMSTRONG LS 1026" AS PER PARTITION PLAT NO. 1991-25, C.S. 1188, RECORDED OCTOBER 28, 1991.
- FOUND 5/8" IRON ROD WITH YELLOW PLASTIC CAP STAMPED "ARMSTRONG LS1026" AS PER PARTITION PLAT NO. 1997-30 BY DAVID B. ARMSTRONG, LS 1026, RECORDED NOVEMBER 17, 1997.
- $\varnothing$  FOUND 5/8" IRON ROD WITH YELLOW PLASTIC CAP STAMPED "CORNERSTONE SURVEYING INC." AS PER PARTITION PLAT NO. 2007-23 BY JACK L. WATSON, LS 2734, RECORDED JULY 2, 2007.
- FOUND 3-1/4" BRASS CAP BY B.L.M. CADASTRAL SURVEYORS, PERPETUATION OF EARLIER ESTABLISHED MONUMENT BY PRIVATE SURVEYORS.
- FOUND 2-1/2" BRASS CAP AS PER THE PLAT OF IDLEWAY ACRES BY LAURENCE C. STRATTON, PE 4503, RECORDED MARCH 15, 1963. OVERHEAD POWER POLE
- (1) PROPERTY OWNER INFORMATION

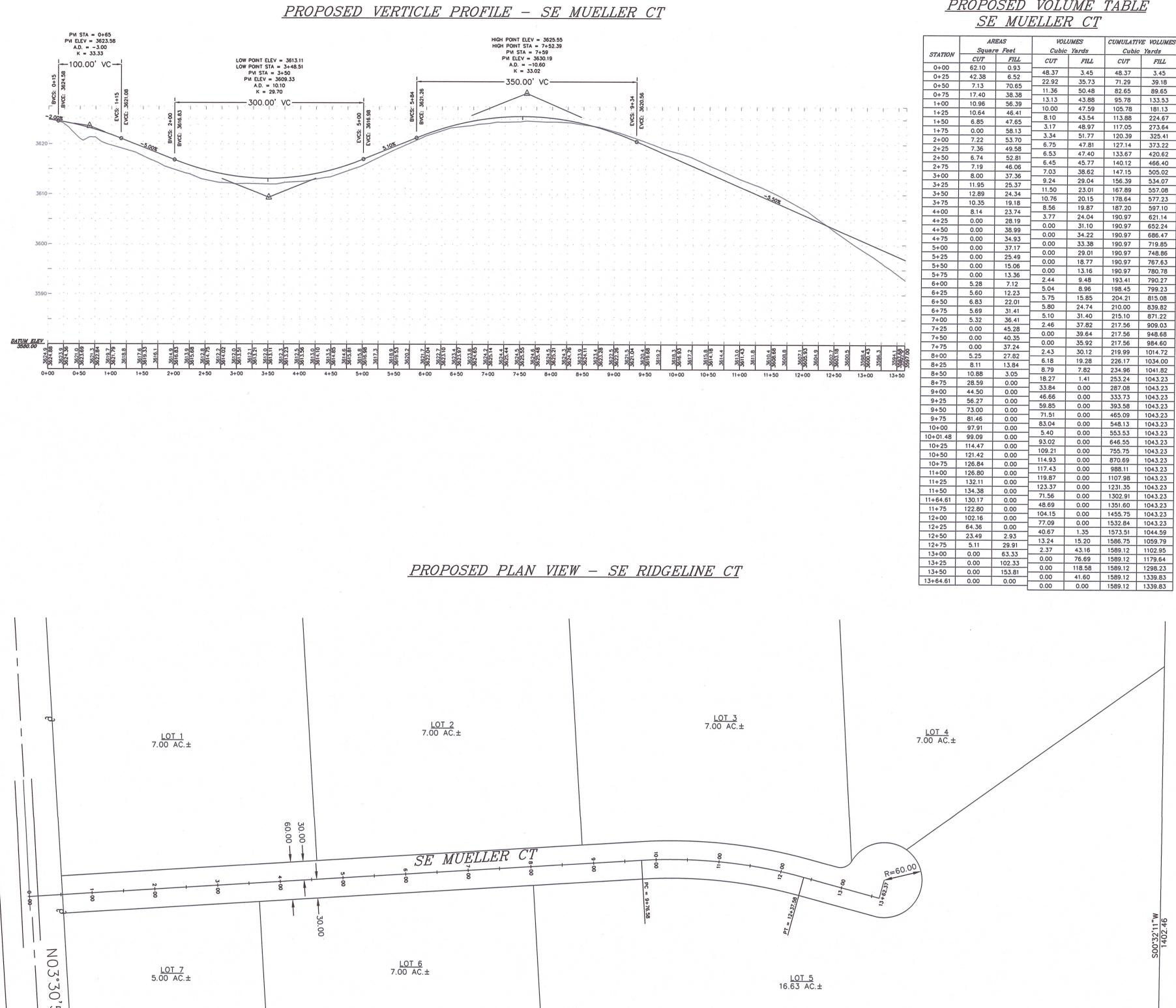
WILL BE CONSTRUCTED TO COUNTY STANDARDS BASED ON THE ROAD CROSS-SECTION AND THE PROPOSED HORIZONTAL AND VERTICAL ALIGNMENTS AS SHOWN HEREON. - A PROPOSED ROAD MAINTENANCE AGREEMENT IS INCLUDED WITH THIS APPLICATION AND WILL BE RECORDED SIMULTANEOUSLY WITH THE FINAL PLAT.

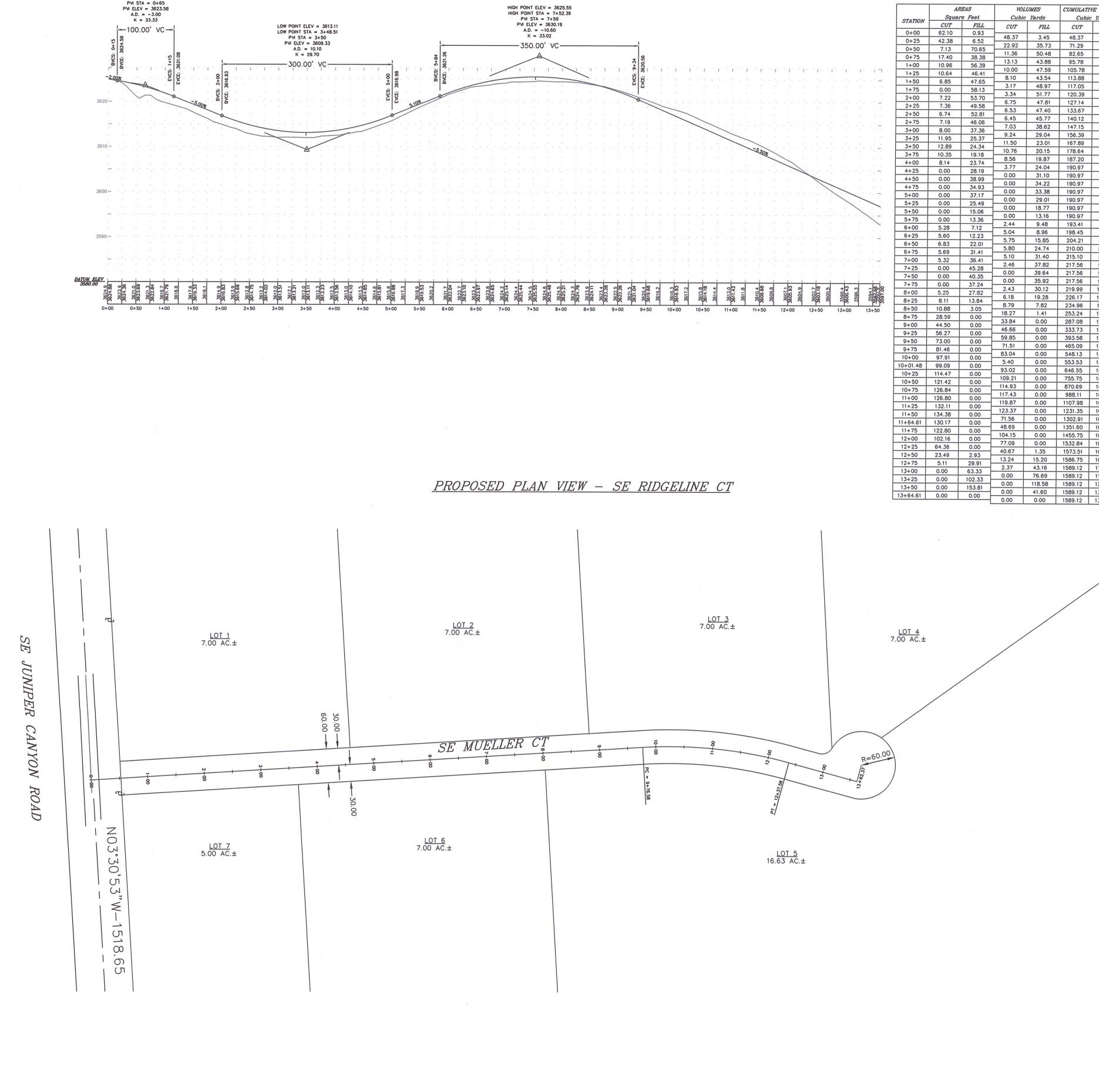
10		NG PROPERTY OWN		
10.	NAME	ADDRESS	TAX LOT	WELL LOG
1			161717C000100	x
2	IAN SHIDELER	10111 SE PRAIRIE SCHOONER RD. PRINEVILLE, OR 97754	161717C000200	x
3			161717C000300	
4	LINDA GEHLAN	7940 SW 191ST AVE BEAVERTON, OR 97007	161720A002600	×
5	GRANT & TRACY HAMILTON TRUST	60825 RAINTREE DR. BEND, OR 97702	161720B000100	
5	AARON & LACEY HARTMANN	PO BOX 1509 TERREBONNE, OR 97760	161720B000200	
7	JOSEPH SCHOLL	177 KRILEY GULCH RD. CARMEN, ID 83462	161720B000300	x
3	ASHLEE & MATTHEW FRASER	14199 SE JUNIPER CANYON RD. PRINEVILLE, OR 97754	161720B000400	
9	JASON & DAWN WILSON	14225 SE JUNIPER CANYON RD. PRINEVILLE, OR 97754	161720B000500	×
0	LORETTA RISER	14247 SE JUNIPER CANYON RD. PRINEVILLE, OR 97754	161720B000600	
1	DAVID BACA	14281 SE JUNIPER CANYON RD. PRINEVILLE, OR 97754	161720B000700	
2	RICHARD BANKS	10721 SE MCCREARY LN. BORING, OR 97009	161720B000800	×
3	SCOTT & ANNA CORRBETT	14349 SE JUNIPER CANYON RD. PRINEVILLE, OR 97754	161720B000900	×
4	RICHARD BUCKNELL	12133 LEWIS LN. NAMPA, ID 83686	161720B001000	
5			161720B001100	
6	CROOK COUNTY	300 NE THIRD ST. PRINEVILLE, OR 97754	161720B001200	
7			161720B001300	x
8	JOHN LINDSEY	PO BOX 829 PRINEVILLE, OR 97754	161720B001400	
9	KIPLING & CRYSTAL SWEET	14547 SE JUNIPER CANYON RD. PRINEVILLE, OR 97754	161720B001500	
0			161720B001600	
1	WRIGHT ROBERT & KATHERINE REV. TRUST	14532 SE JUNIPER CANYON RD. PRINEVILLE, OR 97754	161720B008300	×
2	TRACY HUGHES & THOMAS ARANT	1779 SW LOCKWOOD CT. SHERWOOD, OR 97140	161720B008402	x
3	RICHARD & JEANETTE DOANE	10900 BETHEL RD. AMITY, OR 97101	161720B008403	х
WN	ER OF RECORD	AUTHORIZED AGENT	CROSS APEA OF	ייייע אייי
AN AND SHAWNTELLE MUELLER		GREGORY KELSO 765 NW THIRD STREET	<u>GROSS AREA OF SUBDIVIS</u> 58.72 ac±	
G FORK, MT 59911 06) 250-1986		PRINEVILLE, OR 97754 (541) 420-8057	TRACT BOUNDAR	Y LEGEL



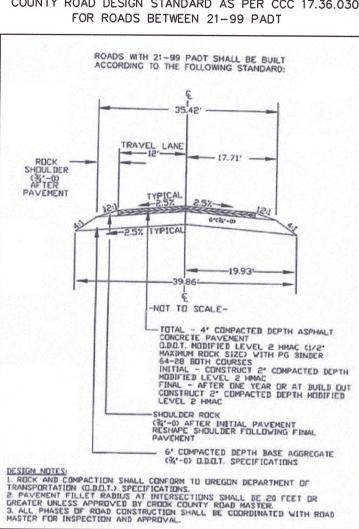


TENTATIVE PLAN FOR THE PROPOSED MUELLER SUBDIVISION, BEING PARCEL 1 OF PARTITION PLAT 2024–06, LOCATED IN SECTION 20, TOWNSHIP 16 SOUTH, RANGE 17 EAST, W.M., CROOK COUNTY, OREGON. W.O. 1620





## <u>PROPOSED VOLUME TABLE</u>



PARCEL 2 31.21 AC.± VOT A PART-

<u>PREPARED FOR</u> SEAN AND SHAWNTELLE MUELLER PO BOX 2707 BIG FORK, MT 59911 (406) 250-1986

PREPARED BY KELSO LAND SURVEYING, LLC. 765 NW THIRD STREET PRINEVILLE, OR 97754 (541) 420, 8057 (541) 420-8057

REGISTERED PROFESSIONAL AND SURVEYOR ANUARY 21, 1997 2796 RENEWS 6 30/27

COUNTY ROAD DESIGN STANDARD AS PER CCC 17.36.030