Exhibit 18

Planning 1/10/2024

Received by Crook County

Hannah Elliott

From: Katie McDonald

Sent: Thursday, January 11, 2024 10:21 AM

To: Plan

Subject: Fw: Open Record Submittal File No. 217-23-001215-PLNG

Attachments: 01 10 2024 Ltt Planning Commission with Exhibits.pdf; SKM C750i24011015220.pdf;

Golden Eagle Ex.pdf; New Evidence Exhibits.pdf; Oregon SOS Ex.pdf; Road

Maintenance.pdf

please include in the record - with the email

Katie McDonald, Sr. Planner

Crook County Community Development



CONFIDENTIALITY NOTICE - This e-mail may contain information that is privileged, confidential, or otherwise exempt from disclosure under applicable law. If you are not the addressee or it appears from the context or otherwise that you have received this e-mail in error, please advise me immediately by reply e-mail, keep the contents confidential, and immediately delete the message and any attachments from your system.

From: Tami MacLeod <tmacleod@lynchmurphy.com>

Sent: Wednesday, January 10, 2024 3:58 PM

To: Katie McDonald <Katie.McDonald@crookcountyor.gov>; plan@crookcounty.gov <plan@crookcounty.gov>

Subject: Open Record Submittal File No. 217-23-001215-PLNG

Good afternoon -

Attached please find the submittal on behalf of David and Joanne Orr. Please include these documents in the record for the Hustons' Commercial Event Permit Application referenced above.

Respectfully submitted,

TAMI MACLEOD

LYNCH MURPHY MCLANE LLP

747 SW MILL VIEW WAY | BEND, OREGON 97702

DIRECT: 541.323.0174 | OFFICE: 541.383.5857 | FAX: 541.383.3968

tmacleod@lynchmurphy.com | www.lynchmurphy.com

[CAUTION:This email originated from outside of the organization. DO NOT CLICK LINKS or open attachments unless you recognize the sender and know the content is safe]

LYNCH MURPHY MCLANE LLP ATTORNEYS AT LAW

Tami MacLeod tmacleod@lynchmurphy.com 541-383-5857 office line

January 10, 2024

VIA EMAIL ONLY

Crook County Planning Commission Attn: Katie McDonald, Senior Planner 300 NE 3rd Street Prineville, OR 97754

Subject: Applicant/Property Owner : File Number :

Gregory and Karen Huston

217-23-001215-PLNG

Dear Commissioners and Planning Staff:

Our office represents David and Joanne Orr (Trustees of the David and Joanne Orr Trust), owners of real property located at 8892 NW Campbell Ranch Road, Prineville, Oregon ("Orr Property"). The Orrs' home on the Orr Property is directly across from the entrance/exit to the event venue for the proposed commercial event permit ("Event Center").

The Orrs have first hand experience with what it will mean if the above-referenced commercial event permit ("Permit") is approved. The Applicants Gregory and Karen Huston, or their ranch manager Blair Parsons and his family, robustly operated a commercial wedding and event business at the Event Center during the 2022 summer harvest season, holding thirteen (13) commercial events between early May, 2022 and mid-September, 2022 (thirteen events over a nineteen-week period, or nearly 70% of the weekends). The Orrs can speak directly about the negative impacts not only to nearby farming and ranching, but also the negative impacts in general.

Included with this submittal is a Declaration of David Orr, with accompanying exhibits. Specifically for Mr. Orr's Declaration, the exhibits are a map showing the proximity of the Orrs' property and home to the entrance/exit to the Event Center, detailed logs of the thirteen events in 2022 including trail camera photographs of the vehicle traffic, and a map depicting Campbell Ranch Road.

Also as part of this submission are the following exhibits/documents:

A. Documents form the Code Enforcement matter (Case No. 22-079) showing not only the event but also with evidence of the nature of the Event Center and activities;

LYNCH MURPHY MCLANE LLP

ATTORNEYS AT LAW

- B. Information about identification of Golden Eagle nests on Fahlstrom property during 2006 partition application;
- C. Oregon Secretary of State search showing there is no licensed or registered business for the entity that operated the Event Center during 2022 (as shown in the evidence include in Exhibit A hereto and Exhibit B and C to *David Orr Declaration*); and
- D. Road maintenance agreement for Campbell Ranch Road after it departs from the railroad tracks, proposed as the ingress and egress for the Event Center.

A couple of other items the Orrs would like to mention:

- 1. The Orrs question who is actually receiving the income from the commercial events and Event Center. It is the Orrs understanding that it is Applicants' ranch manager Blair Parsons and/or his wife Tanya who are operating the event business,¹ so it raises the question whether the income from the Event Center is going to Applicants or the Parsons. If it is going to the Parsons, then the argument about the Event Center economically supporting the ranching activities on the Applicants' property fails. The Planning Commission should require Applicants to demonstrate that the income generated by the Event Center is actually supporting their ranching operations.
- 2. Speaking of the Applicants' ranching operations, during the public hearing, Gregory Huston testified that he has two ranching operations in Central Oregon, one on the subject property and one located in Deschutes County, Oregon. However, the only income and expense information submitted by Applicants in support of the Permit is a single page document from their CPA showing simply "farm" income and expenses (Exhibit U to Applicants' Narrative). There is no way to determine whether this "farm" income is from the Crook County property, the Deschutes County property, or both. The Planning Commission must have more detailed information before it to know whether the criteria of CCC 18.16.055 is satisfied.
- 3. Exhibit U to Applicants' Narrative also does not make sense. The gross income from events in 2021 and 2022 shown on this document seems inconsistent with what was happening in reality. The Orrs are aware of four

¹ Exhibit T to Applicants' Narrative/Burden of Proof is a sample of a contract used for the Event Center, for an event that was held May 2023. As indicated on Exhibit T, the contract is signed by Tanya Parsons, not Applicants.

LYNCH MURPHY MCLANE LLP

ATTORNEYS AT LAW

events in 2021, one a charity fundraiser for which Applicants testified they did not charge a rental fee, two family/friend weddings and one potential commercial event. Yet gross income for 2021 is shown to be <u>more</u> than 2022, the year that there where thirteen (13) events, at least twelve (12) of which were "commercial" (see *David Orr's Declaration* and Exhibits B and C thereto). And while it is certainly possible for each event to be priced differently, we know from Exhibit T to Applicants' Narrative that for the type of events that were held in 2022 (3-days used) the rental fee was \$3,500. For argument's sake, if each of the 2022 events charged this same amount, that is gross income of \$45,500 alone from the rental charge. Also of note, Applicant testified the ranching income in some years was \$30,000-\$40,000 (or a loss), so certainly income from the Event Center cannot be considered incidental or subordinate as required by County Code.

- 4. There has been discussion at the hearing and in the Applicants' submittal that the Permit for which they are applying will be valid for themselves <u>and</u> their successors if they sell. This is expressly disallowed by the Crook County Code which provides that Agri-Tourism and Commercial Event Permits are "personal to the applicant" and cannot be transferred to a successor in interest to the property. CCC 18.16.055(3).
- 5. Some of the elements of the Permit are incompatible with farm use. For example, the entire parking area is designated on irrigated land. Applicants testified that this does not negatively impact farm and ranch operations because that area is used to graze cattle when not used for parking. However, the Orrs posit that (a) it is unlikely that the parking area for the Event Center would have cattle grazing and remnants of that activity on "off weekends" when events are not held during the summer and (b) therefore it is likely this is only for "off-season" times. Further, it simply seems incompatible to allow cars to park on irrigated feed land.
- 6. There has been inconsistent statements about how long the "events" last in reality. Testimony ranged from saying it was just "one day" to admitting that "an" event actually takes place over three days (which is consistent with what was done during 2022). One day for set up, the event day, then one day for break down. This is certainly more impactful than a single day "event." The conflict between farm/ranch uses of the surrounding properties and the commercial events is amplified by the multi-day events (conflicts between event traffic for three days and farm/ranch traffic, moving equipment and bringing in third-party contractors for harvesting, and all during harvest season). Three days are 43% of each week, and with Applicants' proposed 33

LYNCH MURPHY MCLANE LLP ATTORNEYS AT LAW

week schedule (March – mid October), that is over half of the weeks during those months (55%).

7. The Orrs' farm use of their property is relevant to the Permit application. Applicants have asserted that the Orrs have no farm use on their property and testified that this conclusion was based on information from Applicants' ranch manager Blair Parsons and some ariel photos. Mr. Orr's Declaration refutes this statement and makes clear he does make farm/ranch use of the his property. Further, this farm/ranch use is negatively impacted by the Event Center – both in terms of disturbance of the area and traffic conflicts. Mr. Orr will pay more for contractor harvesting and those contractors and the Orrs will be inconvenienced by the Event Center.

Based on the evidence in the Record, the Orrs urge the Planning Commission to deny the Permit application.

Respectfully submitted,

/s/ Tami MacLeod
Tami MacLeod

EXHIBIT B



DATE: March 14, 2006

<u>APPLICATION NO.:</u> C-LP-555-06 (NF); C-CU-2296-06 (NF); C-CU-2297-06 (NF)

APPLICANTS: John and Connie Fahlstrom 8899 NW Campbell Ranch Road Prineville OR 97754

AGENT: Craig Kilpatrick

13790 NW O'Neil Highway

Redmond OR 97756

PROPERTY LOCATION: 8899 NW Campbell Ranch Road (T 14 S R 15 EWM (Sec 17, 18) TL 400). (Staff Exhibit 1).

PROPOSAL: A partitioning to divide a 386.67 acre farm parcel to create a 372.67 acre farm parcel (Parcel 1), and two 7.0 acre nonfarm parcels (Parcels 2 and 3); and conditional use approval for a nonfarm residence on each nonfarm parcel in an Exclusive Farm Use EFU-3. (Staff Exhibit 2, 3)

APPLICATION DATE: January 30, 2006

DEEMED COMPLETE: February 7, 2006

50-DAY REVIEW PERIOD ENDS: July 7, 2006

PUBLIC NOTICE: February 13, 2006

PROPERTY OWNER NOTICE: February 13, 2006

STAFF SITE VISIT: March 6, 2006

GEARING DATE: March 8, 2006, March 22, 2006

BACKGROUND

PREVIOUS LAND DIVISIONS: The subject property constitutes a separate parcel from the neighboring parcel described as T 14 S R 15 EWM (Sec 17) TL 600 and 601, and Sec 20 TL 600.

An interim zoning ordinance for Crook County was adopted on April 7, 1971. It was replaced by Crook County Zoning Ordinance No. 5, adopted during June 1973, and Land Development Ordinance No. 6, adopted during December 1973.

#6

2/14/00

Fahlstrom C-LP-555-06(NF); C-CU-2296-06(NF); C-CU-2297-06(NF) Page 8

Published soils data for proposed Parcels 2 and 3 (Staff Exhibit 10):

(1) Lookout very stony loam, Class 7s-1 if non-irrigated.

IRRIGATION: Proposed Parcel 1 has 31.8 acres of irrigation water located on the central lobe of the property. The remainder of Parcel 1 is dry. Parcels 2 and 3 are not irrigated and have no water rights.

TOPOGRAPHY: The proposed farm parcel consists of some level land in the southeastern part of the central lobe of the parcel, where the irrigated land and the existing residence are located. The rest of the farm parcel consists of hilly dryland with some steep slopes, and rimrocks.

Both proposed nonfarm parcels are located on a hillside bench which slopes upward from east to west, in the northeastern corner of the eastern lobe of the property. Steep rimrocks border the bench a short distance to the south, west, and north of the proposed nonfarm parcels, and severely limit access from the nonfarm parcels to the rest of the eastern lobe of the property.

A steep hillside borders the bench and the nonfarm parcels on adjacent properties to the east of the eastern lobe. The hillside descends to level farmlands which stretch away to the east, north, and south.

FLOOD ZONE: The proposed homesites are in Flood Zone X, outside the 500 year flood zone.

 $\frac{\text{WETLAND:}}{\text{area.}}$ The proposed homesites are not in a designated wetland

WILDLIFE: The Oregon Department of Fish and Wildlife indicates that the proposed farm parcel (Parcel 1) is within 0.25 mile of three golden eagle nests. However, the proposed nonfarm parcels (Parcels 2 and 3) and nonfarm residences are outside the 0.25 mile radius of the nests. ODFW indicates that the applicants have followed the agency's recommendations for mitigating adverse impact on the nests, and that the agency has no objection to the proposal. (Staff Exhibit 11)

Planning staff observed several golden eagles on and near the property.

of 46

ahlstrom C-LP-555-06(NF); C-CU-2296-06(NF); C-CU-2297-06(NF) Page 9

Planning staff observed several golden eagles on and near the property.

FIRE: Prineville Fire and Rescue provides fire protection to the property.

Prineville Fire and Rescue recommends that all roads providing access to the property, including Spring Creek Road, be constructed or improved to county road standards.

Planning staff observed that the proposed nonfarm parcels are covered by an unusually dense growth of sagebrush and bitterbrush, with scattered junipers and some bunch grass, which constitutes a potential wildfire hazard.

OTILITIES: Electricity and telephone service are available to the proposed parcels from lines on Campbell Ranch Road and Spring Creek Road.

WATER: Water is provided to the existing primary farm residence on proposed Parcel 1 by an existing well on the parcel. Water is to be provided to the proposed residences on Parcels 2 and 3 by a shared well on Parcel 3, to be located adjacent to the boundary with Parcel 2.

SEPTIC: The existing primary farm residence on Parcel 1 is served by an existing septic system. The proposed residences on Parcels 2 and 3 are to be served by individual septic system. Soil evaluations have been conducted and approvals granted for both nonfarm parcels.

<u>VEGETATION</u>: Except for the area under irrigation, all of the proposed parcels are covered by junipers, sagebrush, bitterbrush, and some bunch grass.

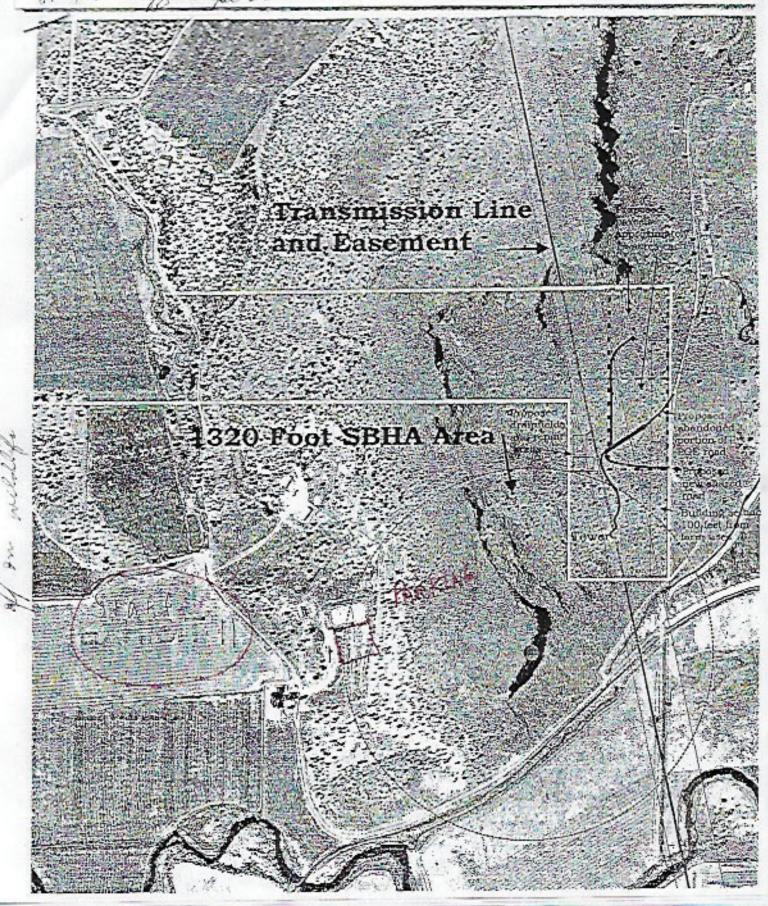
Planning staff observed that this vegetation forms an unusually dense growth on both proposed nonfarm parcels, indicating that they have not been grazed or put to other use in the recent past.

HERBACEOUS FORAGE REPORT: An herbaceous forage report is not required for the present application, in accordance with CCC 18.24.120.

#6

p3

Fahlstrom T14S, R15E, Sec. 00, TL 400



6 p of 46

CODE ENFORCEMENT DOCUMENTS

Case No. 22-079

Gregory and Karen Huston

- 1. Preliminary Compliance Report with Exhibits
 - a. Ponderosa Ranch Events wedding and event website and advertisement (notable statements: guests may hire caterer or prepare own food on site on provided BBQs, photos showing entrance/exit into Orrs home, venue available day of event/day before event and half day day after)
- 2. June 30, 2022: letter from Crook County Code Enforcement to Hustons and their attorney Lisa Andrach
- 3. August 4, 2022: letter from Orrs to Crook County Code Enforcement explaining there is no conditional use permit for activities of Ponderosa Ranch Events, including Ponderosa Ranch Events Facebook post about bookings for the 2023 "wedding season."
- 4. September 1, 2022: Crook County Code Enforcement Notice of Violation to Gregory Huston
- 5. Summary Report of Ponderosa Weddings and Events May October 2022 (provided by Orrs to Crook County on December 14, 2022)

ST 188

Preliminary Compliance Report

Crook County Building Department 300 NE 3rd Street - Rm 12, Prineville, OR 97754 (541) 447-3211 Fax (541) 416-2139

www.co.crook.or.us

FOR OFFICE USE ONLY

CASEFILE#

This report is to be used to provide information about possible violations of the Crook County Code. In order for your report to be accepted, you must fill in all questions completely and to the best of your knowledge. It is important that you supply as much detail as possible. Please be sure to print legibly throughout the entire form.

	ALLEGED VIOLATOR /PROPERTY /OWNER	RINFORMATION		
If property does not have a leg	egal address, you must submit a detailed map and directions to t	he site in order for this report to be accepted.		
Property Owner Name: Gregory and Karen Huston	on			
Is this a rental property? (Ranch Managers are Tan		you know):		
Address of Violation:	ch Road; Prineville, OR (flyers list address as 8790 NW C	ampbell Ranch Road - flyer attached)		
Tax Map #: 14150000-00600-15821	Subdivision:	Lot:		
	ampbell Ranch Road is accessed from Elliott Road (which	n is accessed from Highway 26)		
	ALLEGED VIOLATOR			
Last Name: Huston		Name: Events - www.ponderosaranchevents.com)		
Address: 527 NW Elm Avenue Suite 3	3			
City: Redmond	State: ZIP: OR 97756	Phone:		
	DESCRIPTION OF ALLEGED VIO	LATION		
Code	Тур	e		
0 10 101	(check all that apply)	Roof failure		
Crook County Code Title 15	✓ No Permit	Remodel		
Chapter 15.04	Building Plumbing	Mechanical		
	☐ Fire, Life, Safety issues with Residence ☐	Foundation failure		
	☐ Discharge of sewage on top of ground ☐	Faulty electrical wiring		
Crook County Code		Unlicensed, in-operable, wrecked, dismantled or rially dismantled vehicles stored on property		
Title 08 Chapter 8.08	pa	many dismanted venicles stored on property		
	☐ Discharge of sewage on top of ground			
Crook County Code Title 18		Failure to remove Medical Hardship or Temporary se Residence		
	 Operating a Business in Residential Zone without Conditional Use Permit 	Residence on property without planning approval.		
	Any rights under 1992 CUP no longer exist due to non-us	Two (2) or more dwellings on property. se; there is no land use approval for this particular use		
Other	Enter authority by statute or rule number and description of	of violation.		
	This property does not have a land use			
	permit for an event venue, including			
	weddings and fundraisers	definition of a "private park" (18.08.160 "P")		

VIOLATION INFORMATION	
It is essential that this report be as complete as possible in order for the Code Enforcement Officer to proceed report should include a detailed description of the complaint, complete names of individuals who made the information that can be used as evidence of this violation. Attach additional pages if necessary.	ed with an investigation. Whenever possible, the he alleged violation, and photos or other related
Details of complaint: (be specific)	0.0
The property owners and/or operators of Ponderosa Ranch Events began operating	
venue on the property the Summer of 2021. Beginning in early May 2022 (see attached flyer	and Facebook post), weddings and events
resumed and the Orrs believe events are scheduled for nearly every weekend this s	ummer. Events are attended by
hundreds of people, continue for days including set up and break down, and events	continue until well after midnight.
All attendees arrive by car travel on NW Campbell Ranch Road and food might be be	eing prepared on site as well (this
option is advertised on the website, copies of pages are attached). The Orrs believe	e events largely occur in the "pavilion"
and it is unknown if the pavilion has been permitted, inspected or approved (and the	re is concern regarding the use of hay
bales near places with candles/fires). Attached are printouts from the website from	which this venue is advertised. There
is no land use permit for these activities. The 1992 conditional use permit no longer a	applies to this property due to non-use.
Unable to locate any business registry for "Ponderosa Ranch Events" so it may not be authorized to do b	ousiness in Oregon and does it have insurance.
What direct impact does this complaint (violation) have on you, your property and/or your neighbor	hood?
Traffic, noise, uses unrelated to farm use or farm products, the Orrs personal proper	ty (fence) has been hit and
damaged by an event attendee, dust and concern about fire hazard. The Orrs have	multiple photographs taken from
their property both when events are occurring and when they are not (to show comp	arison on items such as traffic).
This is believed to be a commercial activity unrelated to farm use or farm products.	
ARE THERE ANY KNOWN OR SUSPECTED HAZARDS AT THIS LOCATION?	
IE: Dangerous or unstable residents, dogs, criminal activity, etc. () Yes () No () Unknown If Yes, please identify hazard in detail:	
☆ Can the violation be seen from the road? () Yes () No Particularly traffic	
☆ To the best of your knowledge, are there any "No Trespass" signs posted at/on property site? () Yes	es (□) No
☆ Is the violation property a neighboring property? () Yes () No	
☆ The complainant hereby gives the Code Enforcement Officer permission to use their property for viewing () Yes () No If not, why?:	ng the alleged violation:
A CONTRACT OF THE PROPERTY OF	an provide additional documentation of violation
"CROOK COUNTY ATTEMPTS TO PROTECT THE IDENTITY OF COMPLAINANTS IF DESIRED BY CUNDER OREGON LAW, DISCLOSURE OF PUBLIC RECORDS MAY BE REQUIRED AND THERE IS NO NOT OCCUR. COMPLAINANT UNDERSTANDS AND ACKNOWLEDGES THIS POSSIBILITY AND BY DISCLOSURE OF IDENTITY MAY OCCUR."	GUARANTEE THAT DISCLOSURE WILL
"THE COUNTY WILL ACCEPT ANONYMOUS COMPLAINTS; PROVIDED, HOWEVER, THAT DUE TO COMPLAINTS ARE NOT AS RELIABLE AS THOSE FROM INDIVIDUALS WILLING TO IDENTIFY THAN ONYMOUS COMPLAINTS WILL HAVE LOWER PRIORITY THAN OTHER COMPLAINTS."	THE COUNTY'S BELIEF THAT SUCH EMSELVES, THE INVESTIGATION OF
COMPLAINANT INFORMATION	
Last Name: First Name: Middle initial: Orr David and Joanne (David and Joanne Orr Trust)	
Title (if agency) c/o Tami MacLeod; Lynch, Murphy McLane LLP; (tmacleod@lynchmurphy.com)	
Address: (a) 8892 NW Campbell Ranch Road (Orrs) (b) 1000 SW Disk Drive (Ms. MacL	.eod)
City: State: ZIP: (a) Prineville (b) Bend OR (a) 97754 (b) 97702	Phone: (a) 541-416-2446 (b) 541-383-5857
Signature: Machener, Attorney for orrs attack	Date Signed: 6/13/2022
If you DO NOT live in Crook County, you must list the address or Tax Map # of your Real Property located within Cro	ook County.

AUTHORIZATION FORM

LET IT BE KNOWN that LYNCH MURPHY McLANE, LLP has been retained to act as my authorized agent to perform all acts related to my real property noted below, including filing a code enforcement complaint and communicating with Crook County, and filing applications and/or other required documents relative to the property:

Physical address of property: 8892 NW Campbell Ranch Road, Prineville, OR 97754 and described in the record of Crook County, Oregon as:

14152000-00300-552

PROPERTY OWNER: David A. Orr and Joanne Orr (David and Joanne Orr Trust
Signature: David Q, On Date: 6/1/2023
Print Name: David A. Orr
Mailing Address: 8892 NW Campbell Ranch Road
City: Prineville State: OR Zip: 97754-8118
Home Phone: (541) 416-2446 Cell Phone: () Email: jodink541@sbeglobal.net X Individual(s)
AGENT: Tami MacLeod, Lynch Murphy McLane, LLP
Signature: Date:
Print Name: Tami MacLeod, Lynch Murphy McLane, LLP
Mailing address: 1000 SW Disk Drive
City: Bend State: OR Zip: 97702
Phone: (541) 383-5857 Cell: () Email: tmacleod@lynchmurphy.com



HOME WEDDINGS & EVENTS VENDORS NATURAL BEEF GALLERY INFORMATION

AN AUTHENTIC RANCH VENUE







Most unique and authentic ranch venue in Central Oregon

Make your event special





Ponderosa Ranch

Events is such a

versatile ranch

venue experience!





HOME

WEDDINGS & EVENTS

VENDORS

NATURAL BEEF

GALLERY

INFORMATION

Rustic Ranch Weddings and Events

The Ponderosa is the perfect venue for someone looking for a unique rustic ranch wedding or event. We work with you to make your special occasion one that you will never forget. From the beautiful panoramic view, to the fire pits, horseshoe pits, dance floor, bar area, and rustic She Shed for a private changing area, you will have everything you need to enjoy your special day. Guests may hire a caterer or enjoy putting on their own good ol' fashioned BBQ. You will have the freedom to make your day just how you imagined.







Weddings

If your dream is an outdoor ranch style wedding then this is the place for you! With 900 acres and a wide variety of ceremony locations and photo opportunities you will be able to customize your day to make it totally unique.

Receptions

The Ponderosa offers a large covered pavilion that is perfect for receptions and celebrations. Dine, then dance the night away while having the opportunity to warm up and enjoy the ambiance of two large fire pits.

Parties & Celebrations

The Ponderosa is the perfect venue for company retreats, celebrations or family reunions. Guests will enjoy the fire pits, horseshoe pits, dance floor and use of our barbeque or feel free to bring your own.

© 2023 by Wedding Venue. Proudly created with Wix.com Prineville, OR

Tel 541-233-6069

Follow us



Recommended Vendors

We proudly work with the top professionals in the industry. We have worked with these teams extensively and they share our commitment to excellence.

Event Planner

Firefly Events

Event planning, design and production.

Prineville, OR sheena@choosefirefly.com

Bartending Service

Rollin' Spirits Co.

Bartending service with a country charm.

Prineville, OR rollinspiritsco@gmail.com Tel: (541) 279-3883

Shut Up N' Drink

Fun and edgy bar tending service.

Prineville, OR shutupndrink@gmail.com Tel: (541) 771-5558

Spitfire Mobile

Mobile bar service.

spitfiremobile97759@gmail.com

Floral & Decor

The Posie Shoppe

Local floral shop.

127 Northwest 3rd Street Prineville, OR 97754 info@centraloregonweddingfl owers.com Tel: (541) 447-4397

Le Petit Flower Shop

Local floral shop

<u>lepetitflowershop@gmail.com</u> Tel: (530) 383-2667

Food Service

B's Teriyaki

Family owned & operated food trailer.

Prineville, OR Tel: (509) 989-7799

Photography

Olive and Blu

Unique and personal photographs for your special day!

Prineville, OR reneetooley@gmail.com Tel: (541) 350-6222

Steffany Cooley

Steffany Cooley

Photography

Prineville, OR

steffany_cooley@msn.com

Tel: (541) 815-1136

Ochoco Imagery

Prineville, OR ochocoimagery@gmail.com

Custom Wedding Albums

Flourish Book Co.

A beautiful way to tell the story of your wedding day! Local and handmade leather bound albums.

Prineville, OR



HOME WEDDINGS & EVENTS VENDORS NATURAL BEEF GALLERY INFORMATION

All Natural Beef

Are you looking to serve delicious, tender, natural beef at your next event? Book your event and contact us for affordable options to serve your guests our ranch raised natural beef!

Looking for half or whole beef cut and wrapped to your specifications? We can meet your needs!




The Ponderosa Ranch is comprised of 900 acres of prime grazing ground on the banks of the Crooked River. This lends itself to the perfect conditions to raise our all natural beef.


Our cattle never receive antibiotics, hormones and they are finished longer than other producers offer.

The beef, in turn, is tender, juicy and USDA inspected.

Gallery







HOME WEDDINGS & EVENTS VENDORS NATURAL BEEF GALLERY INFORMATION



The Ranch

The Ponderosa Ranch is made up of 900 acres located on the Crooked River in the heart of Central Oregon. It is a self sustaining working cattle ranch, raising all natural beef, directly off the land itself. Not only will you enjoy views of the snow capped Cascade Mountains, unique rimrock ridges, and lush green fields but you will also experience the history of the ranch with the rustic barns on the property that make for endless photo opportunities.

Let us help you with your special day whether it be the start of your lives together in a special wedding/reception or a company retreat!

Follow us

6



HOME

WEDDINGS & EVENTS

VENDORS

NATURAL BEEF

GALLERY

INFORMATION

FAQ

- Venue is available 8 am 5 pm the day before event to set up and 8 am -12 pm (noon) the day after event for clean up/un-decorating.
- Traeger and BBQ are available for client use
- Private She Shed changing area.
- Barns available to use for photos.
- Client has many options for ceremony locations.
- Client will be responsible for obtaining event liability insurance.
- Licensed/insured bartender required if alcohol will be served.

© 2023 by Wedding Venue. Proudly created with Wix.com Prineville, OR

Tel 541-233-6069





HOME WEDDINGS & EVENTS VENDORS NATURAL BEEF GALLERY INFORMATION

Contact

The Ponderosa Prineville, OR 97754 Tel: 541-233-6069 ponderosaranchevents@gmail.com





Secure your date now!

Email

Phone

Type your message here...

Submit

Hometown Country Throw Down

A Rip-N-Lips Invitational Event

Supporting the Wildland Firefighter Foundation

Family friendly event with music, food, beverages and fun!

May 7, 2022 @ The Ponderosa Ranch

8790 NW Campbell Ranch Rd. Prineville, OR 97754

Redneck Cornhole Tournament: bags fly at 1300

Three bands to keep you entertained:

The Moss Brothers from 1300-1500

Kristi Kinsey & The Whiskey Bandits from 1500-1700

Sleepless Truckers from 1700-1800 and 1900-2000

Live auction at 1800 with swag and raffle ticket sales all day

Beverages by: SHUT UP N' DRINK

Food trucks on site as well!

Visit our <u>website</u> for more info about Rip-N-Lips Invitational, the <u>Wildland Firefighter Foundation</u>, and for the Redneck Cornhole Tournament entry form and rules.























COMPLAINT NOTICE

CODE ENFORCEMENT

300 NE 3rd Street, RM. 12 Prineville, OR 97754 (541) 447-3211

June 30, 2022 Case #: 22-079

Map#: 14150000 Lot#: 600

ATTN: Gregory & Karen Huston

527 NW Elm Avenue, Suite 3

Redmond, OR 97756

C/O: Lisa Andrach Fitch & Neary P.C. 210 SW 5th St., Ste. #2 Redmond, OR 97756

RE: A formal complaint has been received regarding The Ponderosa Weddings & Events Venue located at: 8804 NW Campbell Ranch Road, Prineville, OR 97754

You are alleged to be in violation of the following:

Crook County Code, Title 18, Chapter 18.40:

Operating a Business without a Conditional Use Permit

Complainants specifically allege that:

- Large scale wedding events began operating on the property last year and those events resumed in May of this year.
- The events are attended by 100s of people, continue for days (including set up and break down), and events last past midnight.
- Attendees arrive via NW Campbell Road and food might be prepared on site.
- It is unknown whether the pavilion is permitted.
- There is no land use permit for these activities and the 1992 land use permit no longer applies due to nonuse.

Depending on the findings of the County's investigation, the County may elect to send a Notice of Violation and schedule a hearing.

Our code compliance and planning staff would be happy to meet with you to discuss the use of your property and what is permitted under the 1992 CUP and provide any clarification you may need as you decide on how you wish to proceed.

Sincerely,

Louis Seals

Compliance Officer louis.seals@co.crook.or.us Cell: 541-903-2081

CROOK COUNTY COMMUNITY DEVELOPMENT

August 4, 2022

VIA EMAIL ONLY

louis.seals@co.crook.or.us

Louis Seals Compliance Officer Crook County Community Development 300 NE 3rd Street, Room 12 Prineville, OR 97754

Subject: Code Enforcement Case No. 22-079

Ponderosa Ranch Events

Dear Louis:

Thank you for your letter of August 1, 2022, to me and Ms. Andrach, on behalf of our respective clients. I have reviewed it with my clients David and Joanne Orr.

While I agree that mediation is often an effective dispute resolution tool, we unfortunately do not see how it could lead to a resolution of the Orrs' code enforcement complaint here.

Fundamentally, there is <u>no</u> land use permit for the wedding and event activities on the Hustons' property. The 1992 conditional use permit allows a private park,¹ and under the County's own definition of a "private park," there is no plausible position that the current activities meet that definition.² Further, as I review the County's zoning ordinances, I do not see any permitted use (outright or conditional) that covers the extremely large and loud wedding events that are happening.

¹ If the 1992 CUP even remotely covers these events, under Oregon law, that permit is no longer valid or applicable to the subject property due to lengthy non-use.

² "Private park" means land that is used for low impact casual recreational uses such as picnicking, boating, fishing, swimming, camping, and hiking or nature-oriented recreational uses such as viewing and studying nature and wildlife habitat, and may include play areas and accessory facilities that support the activities listed above, but does not include tracks for motorized vehicles or areas for target practice or the discharge of firearms. Crook County Code 18.08.160 P Definitions. <u>Clearly</u> the activities of Ponderosa Ranch Events is not "low impact," "casual," or "recreational."

The Orrs filed their complaint close to two (2) months ago, and we are concerned that there will be no enforcement action prior to the end of "wedding season." Additionally, Ponderosa Ranch Events is already encouraging bookings for next year, despite the pending code enforcement complaint. Please see the attached printout from Ponderosa's Facebook account from just a few days ago.

At this point, the only option we really see in terms of next steps, is to move to a citation. To our knowledge, the Hustons have not responded at all to your notice of code violation from over a month ago. It certainly feels as there is strong motivation to simply stall this out as long as possible so that booked events do not need to be cancelled. I can understand that cancellation would cause couples distress, but the ongoing activities are also very distressing to the Orrs.

We look forward to the County taking the next steps in enforcement. If you have any questions or wish to discuss, please do not hesitate to contact me.

Respectfully submitted,


/s/ Tami MacLeod

Tami MacLeod

Attachment

cc: David and Joanne Orr (via email only, w/attachment) Lisa Andrach (via email only, w/attachment)





CODE ENFORCEMENT

300 NE 3rd Street, RM. 12 Prineville, OR 97754 (541) 447-3211

Notice #: 090122A

Case #: 22-07

NOTICE OF VIOLATION AND PROPOSED CIVIL PENALTY Before the Hearings Officer of Crook County

Date Delivered:
Date Mailed:

Type of Service:

Service by Mail

X

X Service by EmailDate Emailed: イー/ころのススDate Posted:	Mailing Address: 527 NW ELM AVE., Swit #3 City, State, Zip: REDMOND, OR 97756 Date Violation(s) Occurred: From: Smills, 2022 To: Hesen Continuing Violation(V) N	The person cited committed, or allowed to be committed, the violation(s) of law described below, at the following address: Address of violation(s): Active Committed, the violation of a city, State, Zip: Finel/16, OR 97754 Property Description: Township 14 Range 15 Section 0/00 Tax Lot(s) 0000	Law(s) Violated: CCC Title15, Chapter 15.04, No Permit(s) CCC Title 8, Chapter 8.08, Accumulation of Waste and Solid Waste CCC Title 8, Chapter 8.08, Accumulation of Unlicensed, Dismantled, Inoperable Vehicles CCC Title 8, Chapter 18.40, Operating a Business without a Conditional Use Permit CCC Title 18, Chapter 18.132 Residing in an RV on Private Property (used as a dwelling) Other; CCC Title 18, Chapter 18.13 Residing in an RV on Private Property (used as a dwelling)	Description of violation(s) 1. EFU-2 Zone Deer not Alow A Nedding Yeary Levert Lenter As An Out-Wight Dermitted USE. Maximum Civil Penalty: \$500 Fr. Dev.	2. Maximum Civil Penalty: \$	I hereby certify, under penalties provided by ORS 153.990, that I have reasonable grounds to believe that the above person committed or allowed to be committed the above-described offense(s).
		Mailing Address: 527 NW Elm Ave., Swit #3 City, State, Zip: ReDMOND, OR, 97756 Phone #: 541-604-4075 Date Violation(s) Occurred: From: Smilb, 2022 To: Hesen Continuing Violation(V)/ N	Mailing Address: 527 NW Elm Ave., Swife #3 City, State, Zip: REDMOND, OR 97756 Date Violation(s) Occurred: From: Ann 18,2022 To: Present Continuing Violation(V) N The person cited committed, or allowed to be committed, the violation(s) of law described below, at the following address: Address of violation(s): REDY/NW Lambell Lanch Rd City, State, Zip: PriveUNIs, OR 97754 Property Description: Township 14 Range 15 Section 00/00 Tax Lot(s) 00/00	Mailing Address: 527 NW Elm Ave., Swite #3 City, State, Zip: **EDMOND*, OR 97756 Phone #: 541-604-4075 Date Violation(s) Occurred: From: **Am 18,2022* To: **Hesen** Continuing Violation(?)* N The person cited committed, or allowed to be committed, the violation(s) of law described below, at the following address: Address of violation(s): **BEO4 NW **Impbell **Banch** **Banch** **Banch** **Banch** **Section **O400** Tax Lot(s) **O40** CC Title15, Chapter 15.04, No Permit(s) CC Title 8, Chapter 8.08, Accumulation of Waste and Solid Waste CC Title 8, Chapter 8.08, Accumulation of Unlicensed, Dismantled, Inoperable Vehicles CC Title 18, Chapter 18.40, Operating a Business without a Conditional Use Permit CCC Title 18, Chapter 18.132 Residing in an RV on Private Property (used as a dwelling) Sother; CCC Title 18, Chapter 18. Chapter 18. Specify: **WEDDATE 16.040** Total 19. Total 19. Conditional Use Permit 19. Total 19. CCC Title 18. Chapter 18. Chapter 18. Conditional Use Selection 19. Total 19. Conditional Use Selection 19. Conditional Us	We, Suita 756 756 2022 To: He committed, the lanch led Cit Sange 15 Stange Usiness without a RV on Private Poecify: Wetanhout A Permitted Metanhout A Pe	Mailing Address: 537 NW ELM AVE., Swite #3 City, State, Zip: #EDMOND OR 97756 Date Violation(s) occurred: From: \$\frac{\text{An IB_2QQZ}}{\text{Port}} \text{To: Present.} \text{Continuing Violation(\vec{V}) N} The person cited committed, or allowed to be committed, the violation(s) of law described below, at the following address: Address of violation(s): ##EDMOND OF TAX Lot(s) OF TAX Lo

*For each Continuing Violation, a civil penalty – up to the Maximum Civil Penalty identified above – may be imposed for each day beyond the "Date Violation(s) Occurred" that the violation continues to exist. Prineville,

Annex Building 320 NE Court S

TIME AND LOCATION

DATE,

APPEARANCE

HEARING

YOUR

Location:

AM PM

1:30

2

Date:

Title: Compliance

SEA.

Printed name:_

YOU HAVE THE RIGHT TO A HEARING



CODE ENFORCEMENT

300 NE 3rd Street, RM. 12 Prineville, OR 97754 (541) 447-3211

Notice #: **のの**1 23分

Case #: 22 -O

NOTICE OF VIOLATION AND PROPOSED CIVIL PENALTY Before the Hearings Officer of Crook County

*For each Continuing Violation, a civil penalty – up to the Maximum Civil Penalty identified above – may be imposed for each day beyond the "Date Violation(s) Occurred" that the violation continues to exist.

INSTRUCTIONS: Please read this page carefully!

Penalty for each violation, (c) requiring you to immediately cure the violation(s), and (d) containing such other terms and You have been issued a Notice of Violation and Proposed Civil Penalty because of the violation(s) of law stated on the front of this form. Resolution of the violation will proceed under the procedures set forth in CCC 8.16.070-240, a copy of which is included with this notice. You MUST exercise ONE of the following three Appearance Options. If you fail to exercise one of these three options (or request to reschedule the hearing) within the time specified, you will waive your right to contest the Notice of Violation and the Hearing Officer will issue an Order (a) holding you responsible for the violation(s), (b) requiring you to pay the Maximum Civil Penalty shown on the Notice of Violation and Proposed Civil conditions as the Hearings Officer chooses to impose.

Appearance Options:

- Enter a plea of "guilty" by written appearance. Individuals may sign the Statement of Understanding below Note: You may be subject to additional civil penalties, court actions, or other legal remedies if the violation(s) and mail this form, together with a check or money order payable to Crook County, to the Remittance address below. Your plea must be received by Crook County at least 7 business days prior to the hearing. which are the subject of this notice are not also corrected.
- Personally, appear at the hearing. If you choose this option, you must personally appear on the date and at the need to have with you any evidence you want the Hearings Officer to consider and any witnesses you want to have testify. If you choose, you may retain a private attorney to represent you at the hearing. Even if represented time scheduled for the hearing and enter a plea. If you plead "not guilty" when you appear, you should be prepared to present your case to the Hearings Officer at that time. This means that when you appear, you will by an attorney, your presence is still required at the hearing. ۲**:**
- appearing, individuals may submit a written statement in lieu of appearance. This statement must be singed and forwarded to Crook County at the correspondence address below. Written statements must be received by the County a least 7 business days prior to the hearing. Please include a copy of this notice with your statement. Under this option, a hearing will be held at which the County will present evidence and the Hearings Officer will Enter a plea of not guilty by written statement in lieu of appearance. As an alternative to personally consider your written statement in lieu of your live testimony. 3

Default Warning: If you fail to exercise one of the three Appearance Options identified above, the Hearings Officer or and will impose judgment against you. Judgment will include imposition of the Maximum Civil Penalty and an order requiring you to immediately correct the violation(s).

having been ordered or required to do so is a separate violation and is subject to additional civil penalties, court actions, a violation Failure of Compliance Warning: Failure to pay a civil penalty imposed by a Hearings Officer or correct liens, garnishments, interest charges and other involuntary collection remedies. ORDERS AND DECISIONS OF THE HEARINGS OFFICER WILL BE MAILED TO YOU WITHIN FOURTEEN (14) DAYS OF THEIR ISSUANCE.

form) with your request, with the reasons for the request and the County's position on the request. You will be contacted to reschedule your hearing and subsequently notified by mail in confirmation. HOW TO REQUEST RESCHEDULING OF HEARING: Requests to reschedule a hearing must be made in accordance with CCC 18.16.130-35, in writing and delivered to Craghead Law LLC, PO Box 5833, Bend, OR 97708, with a copy served to the County at the Correspondence Address below. Please attach a copy of the Notice of Violation (the other side of this form) with your request, with the reasons for the request and the County's position on the request.

ate: _
Die
Signature:

STATEMENT OF UNDERSTANDING

- I, the undersigned, do hereby acknowledge that I understand the following:
- I have read and understand the Notice of Violation and Proposed Civil Penalty and the above instructions.
 - My payment of the fine is an admission of the existence of the violation alleged in this notice.
- My payment of the fine amount and the \$250 administrative fee for the hearing does not relieve me of my responsibility to correct the violation, and to comply with all applicable laws.
 - Additional notices of violation may be issued if I fail to correct the violation or violate other applicable laws.

Date:	
	City, State, Zip:
Signature:	Address:

Crook County Treasurer Remittance Address:

200 NE 2nd Street, Prineville, OR 97754

Crook County Community Development Department 300 NE 3rd Street, Rm 12, Prineville, OR 97754 Correspondence Address:

541-447-3211

If you have questions about the violation(s) identified on the front of this form, contact Crook County Code Enforcement at: 541-447-3211 (Ext # 244)

CROOK COUNTY COMMUNITY DEVELOPMENT

30 of 46

REPORT FOR PONDEROSA WEDDINGS AND EVENTS SUMMARY OF 2022 EVENTS MAY - OCTOBER

The Ponderosa Weddings and Events ("Ponderosa") is a commercial ranch-style event venue that is marketed on its website as a location conducive to occasions such as weddings, company retreats, and family reunions. The Ponderosa is on private property owned by Gregory and Karen Huston, located at 8804 NW Campbell Ranch Road in Prineville, Oregon. The property is zoned Exclusive Farm Use. The Hustons¹ began operating large scale weddings and events the Summer of 2021. Events are attended by hundreds of people, continue well into the evenings, and at times last for days.

David and Joanne Orr live on NW Campbell Road ("the Road"). This Road is the only way to access the Ponderosa venue, and to the best of the Orrs' knowledge, it is a private Road. After a particularly sizeable and intrusive wedding event in 2021, the Orrs contacted Crook County to inquire as to the permits Ponderosa had obtained for its business; there were none. The County suggested the Orrs keep a log of the 2022 events and take pictures of the same. This document is a summary of that event log and the various non-farm uses of the Ponderosa property in 2022.

Private events not open to the public

From May to October of 2022, Ponderosa hosted thirteen events, most of which were private weddings. To the best of our knowledge, the only event open to the public was the Rip-N-Lips Invitational on May 7, 2022, a fishing tournament and charity auction event that benefited the Wildland Firefighter Foundation. The Invitational featured three live bands, a live auction, beverages, and food trucks. There were over 400 vehicle trips that utilized the Road in relation to this event from May 3, 2022 to May 11, 2022.² In comparison, on non-event weekends, vehicle trips are 40-45. Due to the size and nature of the Invitational, set up and take down took approximately one week.

Size of events and privacy concerns

Attendance to the private events ranged from 156 vehicles to 530 vehicles, although please note footnote 1 with regard to actual individuals present at each event. The average attendance of the private events was 284.4 vehicles per event. After the first three weekends, at least 1000 vehicles had used the Road. Because each vehicle must drive on the Road to get to the venue, and the Road passes residential homes such as the Orrs, lack of privacy has become a

¹ It is not known whether it is the Hustons themselves operating Ponderosa or whether it is a business venture of their ranch caretakers. Ponderosa is not registered with the Oregon Secretary of State and Ponderosa's website (www.ponderosaranchevents.com) and Facebook page do not identify the individual(s) operating the wedding and event venue. Regardless, the Hustons are the property owner and are either conducting the business themselves or expressly permitting it.

² Though we have access to the number of cars that pass along the road, we do not have an accurate estimate of the people present at the event. However, since there are most likely more than one person in each car, one can properly presume that there are more people than cars in attendance at these events.

serious issue for the occupants of these homes. Constant traffic before, during, and after these events has become a significant intrusion upon what was once an isolated and remote area.

Camping

There were at least five instances of overnight camping during 2022. During the May 15, 2022 wedding event, a total of 11 RVs attended, 10 of which camped overnight on the property. On the July 28, 2022 event, there were campers who began BBQing on the property at around 9:00 a.m. the day following the event.

Food trucks and food preparation

There were at least two events that utilized food trucks, and there was one event where the attendees BBQed on the property. The Ponderosa website lists a food trailer as a recommended food service vendor for events. The website also recommends three difference bartending services, including one mobile bar service.

Speed and alcohol consumption on Road

Like the Invitational event, most of the other events required 2 days to set up and 2 days to take down, which substantially increased traffic on the Road for up to five days total for each event. The high speed of the traffic on the Road was frequently unsafe and too fast for the condition and nature of the Road. On May 13, 2022, a pickup truck pulling an RV on the Road crashed into the Orr's fence. There were three broken posts, rail damage, and non-climb wire damage due to the accident.

Additionally, since many of the events had alcohol trucks present, it was a concern that some departing guests were driving while under the influence of alcohol. This concern was amplified due to the recklessness and speed of some of the drivers leaving events late at night.

Loud music and traffic

Live music and/or loud music was a significant issue at nearly every event. Because many events ended between 10 p.m. and 11 p.m., the music continued until a similarly late hour. Additionally, traffic on the Road continued until very late in the evening. There were regularly vehicles driving on the Road after 10 p.m. When it was dark outside, vehicle headlights from the traffic invaded the residential properties. During daylight, the traffic was also extremely noisy and disruptive. Further, being a gravel road, the noise generated from the approximately 400 vehicle trips is significant and disruptive. As stated above, nearly all events required multiple days for set up and take down, meaning that the Road would remain in heavy use for days before and after the event itself.

Watering Down of the Road

Because of the increased use of the Road, dust was a constant problem for the properties near to it. In five months, Ponderosa watered the Road a total of five times. The Orrs watered the Road on their own time and with their own equipment due to the amount of dust that the increase in traffic had created. Moreover, the condition of the Road has deteriorated due to the

high traffic level. The Ponderosa did work on their driveway, but the work knocked down the washboards that had been made in the Road and created bare dirt that ended up making the area even dustier than before.

Conclusion

It is clear from this summary report that the Hustons (or their agents) are operating a commercial business without land use approval. The conditional use permit from 1992 has long-since expired due to non-use,³ and there is no other permitted use that Ponderosa can claim under the Crook County Code. It is also clear that the Orrs have experienced a substantial diminution of enjoyment from their property due to the Hustons' improper activities.

-

³ Any rights permitted under the 1992 CUP were lost long ago due to discontinuance of the approved use approximately in the mid to late 1990s. Consistent with *Fountain Village Development Co. v. Multnomah County*, LUBA No. 2000-051, 39 Or LUBA 207 (2000) *rev'd on other grounds* 176 Or App 213 (2001), it is appropriate for the County to apply its code provisions governing discontinuance of a nonconforming use to determine whether rights permitted under a CUP are lost based on abandonment or discontinued use. Under Crook County Code 18.156.010(2), the period relevant for discontinuance of a nonconforming use is <u>one year</u>.



Business Entity Names returned for:

Name: ponderosa ranch events

Using: Exact Words in Any Word Order

For Active and Inactive businesses.

New Search Printer Friendly

01-10-2024 13:30

Record	Entity Entity	Registry	<u>Name</u>	Namo	Assoc
No	Type Status	Number S	Status	Name	Search

Your search returned no business entity names.

About Us | Announcements | Laws & Rules | Feedback Policy | SOS Home | Oregon Blue Book | Oregon.gov

For comments or suggestions regarding the operation of this site, please contact: corporation.division@sos.oregon.gov



Business Entity Names returned for:

Name: THE PONDEROSA WEDDINGS Using: Exact Words in Any Word Order

For Active and Inactive businesses.

New Search Printer Friendly

01-10-2024 13:33

Record Entity Entity			Assoc
No <u>Type Status</u>	Number Status	Traine	Search

Your search returned no business entity names.

About Us | Announcements | Laws & Rules | Feedback Policy | SOS Home | Oregon Blue Book | Oregon.gov

For comments or suggestions regarding the operation of this site, please contact: corporation.division@sos.oregon.gov



Business Entity Names returned for:

Name: PONDEROSA RANCH

Using: Exact Words in Any Word Order

For Active and Inactive businesses.

New Search Printer Friendly

01-10-2024 13:33

Record No				<u>Name</u> Status	Name	Assoc Search
1	DLLC	ACT	<u>1734087-</u> <u>91</u>	CUR	LIL PONDEROSA RANCH LLC	
2	DLLC	INA	<u>1769306-</u> <u>92</u>	CUR	PONDEROSA PEAKS RANCH LLC	
3	DBC	INA	444259- <u>81</u>	CUR	PONDEROSA PINES RANCH CO.	
4	DLLC	INA	<u>972872-</u> <u>97</u>	CUR	PONDEROSA PINES RANCH CO., LLC	
5	DBC	INA	<u>536438-</u> <u>89</u>	CUR	PONDEROSA PINES WORKING HORSE RANCH LTD.	
6	ABN	INA	724389- 80	CUR	PONDEROSA RANCH	
7	DLP	INA	<u>195222-</u> <u>91</u>	CUR	PONDEROSA RANCH FAMILY LIMITED PARTNERSHIP	
8	ABN	ACT	442536- 98	CUR	PONDEROSA RANCH USA	
9	DBC	INA	395798- 83	CUR	PONDEROSA RETIREMENT RANCH INC.	
10	ABN	INA	746678- 91	CUR	THE PONDEROSA RANCH	

About Us | Announcements | Laws & Rules | Feedback Policy | SOS Home | Oregon Blue Book | Oregon.gov

For comments or suggestions regarding the operation of this site, please contact: corporation.division@sos.oregon.gov

New Search Printer Friendly	Business Entity Data
-----------------------------	-----------------------------

01-10-2024 13:34

Registry Nbr	<u>Entity</u> <u>Type</u>	<u>Entity</u> <u>Status</u>	<u>Jurisdiction</u>	Registry Date	Next Renewal Date	Renewal Due?
724389-80	ABN	INA		12-08-1999		
Entity Name	PONDERC	SA RANC	Н			
Foreign Name						
Affidavit?	N					

New Search Printer Friendly Associated Names

Туре	PPB PRINCIPA BUSINESS		ACE OF				
Addr 1	HWY 395 S						
Addr 2							
CSZ	SENECA	OR	97873	Country	UNITED STA	TES OF AME	RICA

The Authorized Representative address is the mailing address for this business.

	<u> </u>						
Туре	REP AUTHORIZED REPRESENTAT		Start D	ate	11-07- 2007	Resign Date	
Name	SCOTT	CAMPBEI	LL				
Addr 1	7610 SE 162ND AVE						
Addr 2							
CSZ	PORTLAND OR	97236	Coun	try UN	NITED STAT	ΓES OF AMERICA	

Туре	REG REGI	STRANT							
Of Record	470142-95	70142-95 SILVIES VALLEY RANCH, LLC							
Addr 1									
Addr 2									
CSZ					Country				

New Search Printer Friendly Name History

	Name	Name		
Business Entity Name	<u>Type</u>	Status	Start Date	End Date
PONDEROSA RANCH	EN	CUR	12-08-1999	

Please <u>read</u> before ordering <u>Copies</u>.

New Search Printer Friendly Summary History

Image Available	Action	Transaction Date	Effective Date	<u>Status</u>	Name/Agent Change	Dissolved By
	FAILURE TO RENEW	12-09-2007		SYS		
	AMENDMENT OF REGISTRATION	11-07-2007		FI	Representative	
	AMENDMENT OF REGISTRATION	11-18-2005		FI		
	RENEWAL PAYMENT	11-01-2005		SYS		
1	AMENDMENT OF REGISTRATION	01-20-2004		FI		
	RENEWAL PAYMENT	11-06-2003		SYS		
	RENEWAL PAYMENT	10-30-2001		SYS		
	NEW FILING	12-08-1999		FI		

New Search Printer Friendly Counties

Counties Filed

All Counties Filed.

About Us | Announcements | Laws & Rules | Feedback Policy | SOS Home | Oregon Blue Book | Oregon.gov

For comments or suggestions regarding the operation of this site, please contact : corporation.division@sos.oregon.gov

New Search Printer Friendly	Business Entity Data
-----------------------------	-----------------------------

01-10-2024 13:34

Registry Nbr	<u>Entity</u> <u>Type</u>	<u>Entity</u> <u>Status</u>	<u>Jurisdiction</u>	Registry Date	Next Renewal Date	Renewal Due?
746678-91	ABN	INA		02-03-2011		
Entity Name	THE PONI	DEROSA R	ANCH			
Foreign Name						
Affidavit?	N					

New Search Printer Friendly Associated Names

Туре	PPB PRINCIPAL P BUSINESS	LACE OF				
Addr 1	WILDCAT ROAD					
Addr 2						
CSZ	MOLALLA OR	97038	Count	ry UNITED STA	TES OF AMERICA	

The Authorized Representative address is the mailing address for this business.

	<u> </u>								
Туре	REP REPRESENTATIVE			5	Start I	Date	02-03- 2011	Resign Date	
Name	CAROLE	Е	ROSA						
Addr 1	9004 MOUNT ANGEL-GERVAIS ROAD								
Addr 2									
CSZ	GERVAIS (OR 9702	26		Cou	ntry	UNITED STA	ΓES OF AMERICA	

Туре	REG REGISTRA	NT								
Name	CAROLE		ROSA	A						
Addr 1	9004 MOUNT AN	NGE	L-GERVAIS	S ROAI	D					
Addr 2										
CSZ	GERVAIS C	OR	97026		Cour	ntry	UNITED STAT	ΓES OF AM	ERICA	

New Search Printer Friendly Name History

Business Entity Name	Name Type	Name Status	Start Date	End Date
THE PONDEROSA RANCH	EN	CUR	02-03-2011	

Please <u>read</u> before ordering <u>Copies</u>.

New Search Printer Friendly Summary History

Common Co						
Image Available	Action	Transaction Date	Effective Date	<u>Status</u>	Name/Agent Change	Dissolved By
	FAILURE TO RENEW	04-01-2021		SYS		
	RENEWAL PAYMENT	01-25-2019		SYS		
	RENEWAL PAYMENT	01-30-2017		SYS		
	REACTIVATION	04-06-2015		FI		
	FAILURE TO RENEW	02-04-2015		SYS		
	RENEWAL PAYMENT	01-23-2013		SYS		
	APPLICATION FOR REGISTRATION	02-03-2011		FI	Representative	

New Search Printer Friendly Counties

Counties FiledClackamas, Marion

Counties Not Filed (but not necessarily available)

Baker, Benton, Clatsop, Columbia, Coos, Crook, Curry, Deschutes, Douglas, Gilliam, Grant, Harney, Hood River, Jackson, Jefferson, Josephine, Klamath, Lake, Lane, Lincoln, Linn, Malheur, Morrow, Multnomah, Polk, Sherman, Tillamook, Umatilla, Union, Wallowa, Wasco, Washington, Wheeler, Yamhill

About Us | Announcements | Laws & Rules | Feedback Policy | SOS Home | Oregon Blue Book | Oregon.gov

For comments or suggestions regarding the operation of this site, please contact: corporation.division@sos.oregon.gov

Business Name Search

New Searc	h Printer l	<u>Friendly</u>	Bus	Business Entity Data				01-10- 13	-2024 3:34
Registry I	Nbr <u>Entity</u> <u>Type</u>	Entity Status	Juriso	<u>liction</u>	Registry D	ate	Next Renewal Date	Renewal D	ue?
195222-9	DLP	INA	ORE	GON	01-13-20	04			
Entity Name PONDEROSA RANCH FAMILY LIMITED PARTNERSHIP									
Foreign Name									
New Searc	<u>h</u> <u>Printer l</u>	<u>Friendly</u>	Ass	ociated	Names				
Туре	ORK RECORD	S OFFICE							
Addr 1	8880 BAKER	RD		,			•		
Addr 2									
CSZ	BEND	OR 97702	2	Cou	ntry UNIT	ED ST	TATES OF AME	ERICA	
Please click	<u>here</u> for gener	al informatio	n about reg	gistered age	ents and serv	ice of	process.		
Туре	AGT REGISTE	RED AGEN	T	Start	Date 01-	-13-	Resign Da	ate	

Туре	AGT	GT REGISTERED AGENT				Start D	ate	01-13- 2004	Resign Date	
Name	CE			WIN FRAN	ICIS					
Addr 1	1148 NW HILL STREET									
Addr 2										
CSZ	BENI	D	OR	97701		Cou	ntry	UNITED STA	TES OF AMERICA	1

Туре	MAL MAILING	ADD	RESS			
Addr 1	18880 BAKER I	RD				
Addr 2						
CSZ	BEND	OR	97702		Country UNITED STATE	TES OF AMERICA

Туре	GNP GENERAL	PARTNER	Resign Date
Name	NANCY	OREN	
Addr 1	18880 BAKER R	D	
Addr 2			
CSZ	BEND (OR 97702	Country UNITED STATES OF AMERICA

Туре	GNP GENERAL PAR		Resign Date		
Name	IZZY	OREN			
Addr 1	18880 BAKER RD				
Addr 2					

01-10-2024

CSZ	BEND	OR	97702	Country	UNITED STATES OF AMERICA

New Search Printer Friendly Name History

Business Entity Name	Name Type	Name Status	Start Date	End Date
PONDEROSA RANCH FAMILY LIMITED PARTNERSHIP	EN	CUR	01-13-2004	

Please <u>read</u> before ordering <u>Copies</u>.

New Search Printer Friendly Summary History

Image Available	Action	Transaction Date	Effective Date	<u>Status</u>	Name/Agent Change	Dissolved By				
	CERTIFICATE OF CANCELLATION	12-11-2007	12-31- 2007	FI						
	ANNUAL REPORT PAYMENT	12-05-2006		SYS						
I .	AMNDMT TO ANNUAL RPT/INFO STATEMENT	10-05-2006		FI						
	ANNUAL REPORT PAYMENT	12-23-2005		SYS						
	AMENDED ANNUAL REPORT	12-17-2004		FI						
I .	CHANGE OF REGISTERED AGENT/ADDRESS	08-12-2004		FI						
	CERTIFICATE OF LIMITED PARTNERSHIP	01-13-2004		FI	Agent					

About Us | Announcements | Laws & Rules | Feedback Policy | SOS Home | Oregon Blue Book | Oregon.gov

For comments or suggestions regarding the operation of this site, please contact : corporation.division@sos.oregon.gov

New Search Printer	· Friendly	Business Entity Data
--------------------	------------	----------------------

01-10-2024 13:35

Registry Nbr	<u>Entity</u> <u>Type</u>	<u>Entity</u> <u>Status</u>	Jurisdiction	Registry Date	Next Renewal Date	Renewal Due?			
442536-98	ABN	ACT		07-06-2007	07-06-2025				
Entity Name	Entity Name PONDEROSA RANCH USA								
Foreign Name									
Affidavit?	N								

New Search Printer Friendly Associated Names

Туре	PPB PRINCIPAL PLACE OF BUSINESS
Addr 1	695 JOHN LONG RD
Addr 2	
CSZ	OAKLAND OR 97462 Country UNITED STATES OF AMERICA

The Authorized Representative address is the mailing address for this business.

Туре	REP AUTHORIZEI REPRESENTA	Start I	Date	07-06- 2007	Resign Date		
Name	SABRINA	MICHELE					
Addr 1	PO BOX 1095						
Addr 2							
CSZ	DRAIN OR	97435	Cou	ntry	UNITED STA	TES OF AMERICA	

Туре	REG REGISTRANT							
Name	SABRINA	MICHELE						
Addr 1	695 JOHN LONG RD							
Addr 2								
CSZ	OAKLAND OR	97462	Country UNITED STATES OF AMERICA					

New Search Printer Friendly Name History

Business Entity Name	Name Type	Name Status	Start Date	End Date
PONDEROSA RANCH USA		CUR	07-06-2007	

Please <u>read</u> before ordering <u>Copies</u>.

New Search Printer Friendly Summary History

Image Available	Action	Transaction Date	Effective Date	<u>Status</u>	Name/Agent Change	Dissolved By
	RENEWAL OF REGISTRATION	06-02-2023		FI		
	AMENDMENT OF REGISTRATION	05-20-2022		FI		
	RENEWAL PAYMENT	06-08-2021		SYS		
	RENEWAL PAYMENT	06-10-2019		SYS		
	RENEWAL PAYMENT	06-05-2017		SYS		
	RENEWAL PAYMENT	06-04-2015		SYS		
	RENEWAL PAYMENT	05-31-2013		SYS		
	RENEWAL PAYMENT	06-01-2011		SYS		
	RENEWAL PAYMENT	06-23-2009		SYS		
1	APPLICATION FOR REGISTRATION	07-06-2007		FI	Representative	

New Search Printer Friendly Counties

Counties Filed

All Counties Filed.

About Us | Announcements | Laws & Rules | Feedback Policy | SOS Home | Oregon Blue Book | Oregon.gov

For comments or suggestions regarding the operation of this site, please contact : corporation.division@sos.oregon.gov

James Perrigo Construction 5020 S.E. Jerry Drive Prineville, Oregon 97754

Exhibit D

Greg Huston

Fax: 503-769-4525

Project: King Ranch Road

Dec. 01/2011

King Ranch Road project

As per quote: Furnish, haul, place, and water and compact aggregate.

1,003.71 Tons @ \$ 12.30 per ton

Total: \$12,345.63

 Thank you for your business
 6266
 4,115,21

 30 Hα
 4,115,21

Jim Perrigo RICK 2057.61

James Perrigo Construction David 2057.60 1500.00

\$ 12,345,63

COUN 1 CER RECEN MAY

or the operation/maintenance, repair, and replacement of a shared access road to wit. In the NW Campbell Ranch Road.

Road by any owner of property serviced by Campbell Ranch Road. The purpose of this agreement is to fairly distribute the costs of maintenance of Campb

described and be binding on their ogether with their heirs and assigns and may not be amended or revised except by unanimo ne intention of the parties that the terms of this agreement shall run with the land above greement of the fee title holders and holders of encumbrances relating to all the parcels. It is nt shall constitute a covenant between the owners of the described proper heirs and successors.

At such time as all parties agree that, repair, maintenance, or replacement is nece arty (we will refer to as operator 1) shall be nominated to acquire bids for the other parties' Once agreement has been reached as to terms and conditions, operator 1 shall be the work and, when completed, shall, upon acceptance of all parties,

to the arbitrator and the decision of the arbitrator shall be final and binding on all parties arbitrator acceptable to all parties to arbitrate such matters. The p interpretation of any of the provisions of this agreement, then the parties agree to appoint an event that the parties are unable to agree as to the disposition of any matter relating to ement and operation of the access road that is the subject of this agreement, or the irbitration shall born equally by all parties.

with the land and shall continue obligations of the parties to this agreement. This agreement shall eriods of five years unless unanimously amended truing this agreem that actual uses and benefits relate as closely as possible to the cost and for periods of five years and sha retation of the provision of the agreement shall be m or revoked by a covenant running

of Ore wledged the day of RICHARD C. MAY 25 MORTON ्र (हeal) AND TE

in for oregin in the

OFFICIAL SEAL

MORE PERSON

COMMISSION DORSES SETT, EACH

WE SHARE THE SEAL

MORE PERSON

OFFICIAL SEAL

MORE PERSON

MOR