Hannah Elliott Exhibit 11

From: Hannah F. Stevenson < HStevenson@sqlaw.com>

Sent: Thursday, March 20, 2025 4:14 PM **To:** Plan; John Eisler; Hannah Elliott

Cc: Mark D. Shipman

Subject: Additional BOC Record Submittal- Hegele Expansion Request (217-24-000197-PLNG) **Attachments:** Record Submittal Exhibit- Fire Access Map (03-19-2025), 4900-5359-1340, 1.pdf; Record

Submittal Exhibit- Revised Impact Area Map (03-19-2025), 4928-3592-2220, 1.pdf

Received by CCCD

3/20/2025

John and Hannah,

Attached please find and enter into the record the attached two supplemental exhibits in support of Applicant's Aggregate Expansion Request that is currently before the BOC (217-24-000197-PLNG).

These are being submitted to better show where Applicant's Fire Access Road is in light of recent testimony/photograph(s) submitted by Neighbor Sid Eves that suggested he observed Applicant mining outside of their permit boundary based on a photo of a "bulldozer" that was being operated on Saturday, December 7th, 2024.

When photographed, the Cat (bulldozer) was working to clear/maintain the Fire Access Road.

The revised Impact Study Map also includes detail measuring the distance from where Mr. Eves' resides, to the existing pit area.

Please confirm receipt.

Thank you,

Hannah Stevenson

Paralegal - Real Estate & Land Use Practice Group



Willamette Valley Office: Park Place Professional Center, Suite 200 | 250 Church Street SE | Salem, Oregon 97301

Central Oregon Office: Vision Plaza, Suite 150 | 404 SW Columbia Street | Bend, Oregon 97702

Mailing Address: PO Box 470 | Salem, OR 97308

Office: 503.399.1070 | Direct: 503.485.4244 | Fax: 503.371.2927

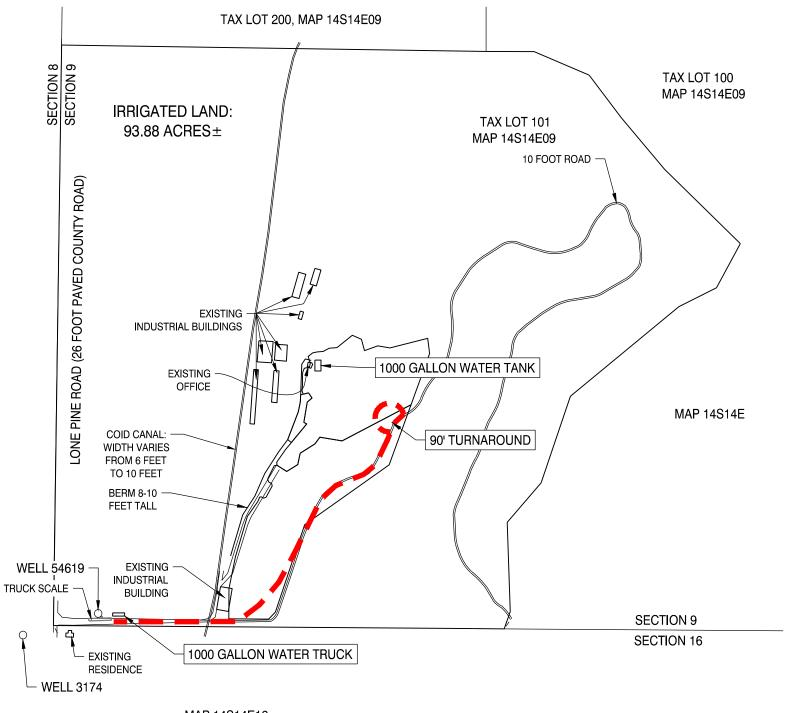
Email | Web

This message & attachments hereto are privileged and confidential. Do not forward, copy, or print without authorization. Sender has scrubbed metadata from the attachment & recipient shall not scan for metadata erroneously remaining. If recipient does not agree to all conditions above, recipient shall delete this message & the attachments & notify sender by email.

[CAUTION:This email originated from outside of the organization. DO NOT CLICK LINKS or open attachments unless you recognize the sender and know the content is safe]

FIRE ACCESS MAP OF PROPOSED MINE EXPANSION **DOGAMI ID NUMBER 07-0150**

LOCATED IN THE SOUTHWEST 1/4 OF SECTION 9, TOWNSHIP 14 SOUTH, RANGE 14 EAST, WILLAMETTE MERIDIAN, 7950 LONE PINE ROAD, CITY OF TERREBONNE, CROOK COUNTY, OREGON CROOK COUNTY PLANNING LAND USE APPLICATION: 217-15 000236-PLNG, 9.0 ACRE MINING SITE APPROVED BY CROOK COUNTY ON MARCH 23, 2016 DATE: MARCH 19, 2025



MAP 14S14E16

LEGEND

FIRE ACCESS

OWNERS

HEGELE CHARLES AND CARLLEEN REVOCABLE TRUST 7950 LONE PINE ROAD TERREBONNE, OR 97760

FOR 11"x17" SHEETS

SCALE: 1" = 600'

REGISTERED **PROFESSIONAL** LAND SURVEYOR

OREGON NOVEMBER 10, 2009 JASON L. SIMES 83256PLS

EXPIRES 6/30/26


HA MCOY ENGINEERING & SURVEYING LLC

PREPARED FOR:

ROCKY HEGELE 7950 LONE PINE ROAD TERREBONNE, OR 97760

PAVED ROAD — — RIM ROCK 50 FOOT SETBACK BOUNDARY LINE EDGE OF IRRIGATED AREA (TOTAL OF 93.88 ACRES±)

HEGELE CHARLES AND CARLLEEN REVOCABLE TRUST 7950 LONE PINE ROAD

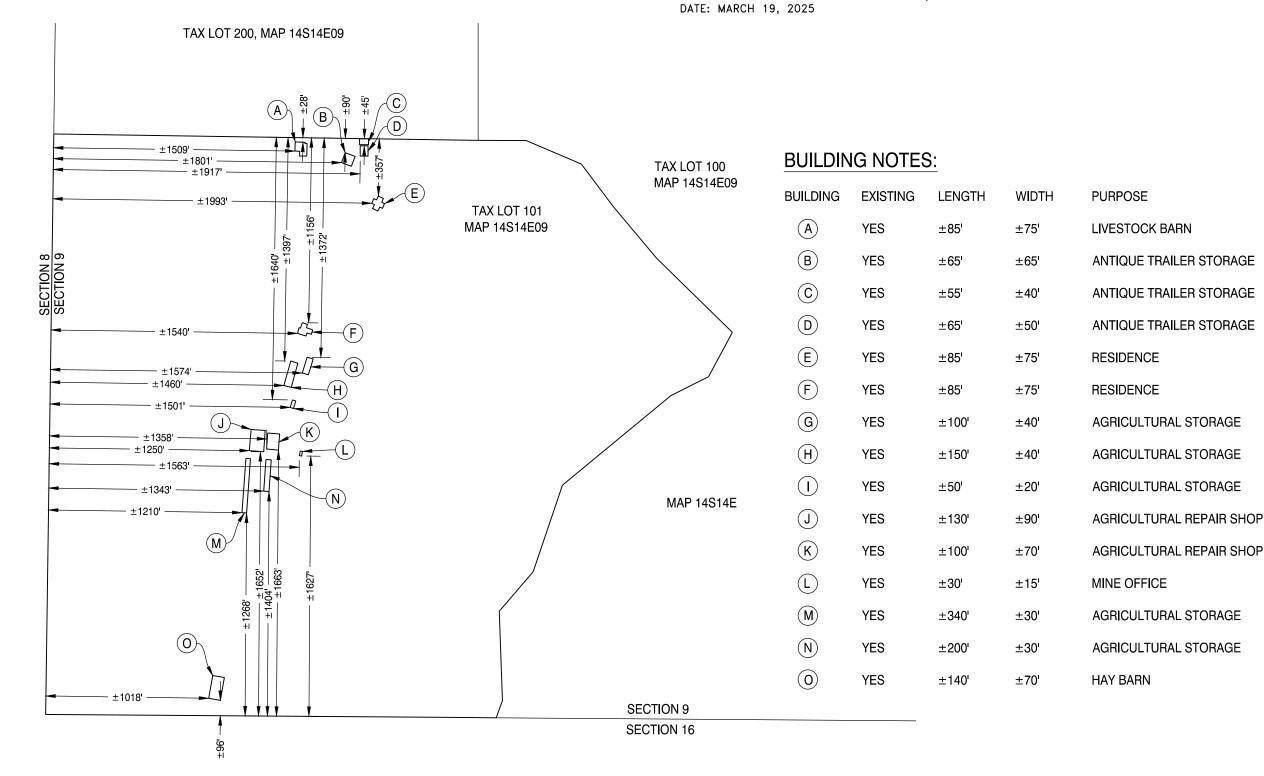


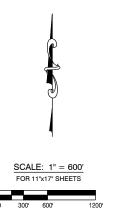
REGISTERED PROFESSIONAL LAND SURVEYOR

OREGON NOVEMBER 10, 2009 JASON L. SIMES 83256PLS **EXPIRES 6/30/26**

HA MCOY ENGINEERING & SURVEYING LLC

PREPARED FOR:





REGISTERED PROFESSIONAL LAND SURVEYOR

OREGON NOVEMBER 10, 2009 JASON L. SIMES 83256PLS EXPIRES 6/30/26

HA MCCOY
ENGINEERING & SURVEYING LLC

1180 SW LAKE ROAD SUITE 20 REDMOND, OR 97756

PREPARED FOR:

ROCKY HEGELE 7950 LONE PINE ROAD TERREBONNE, OR 97760

MAP 14S14E16

OWNERS

HEGELE CHARLES AND CARLLEEN REVOCABLE TRUST 7950 LONE PINE ROAD TERREBONNE. OR 97760