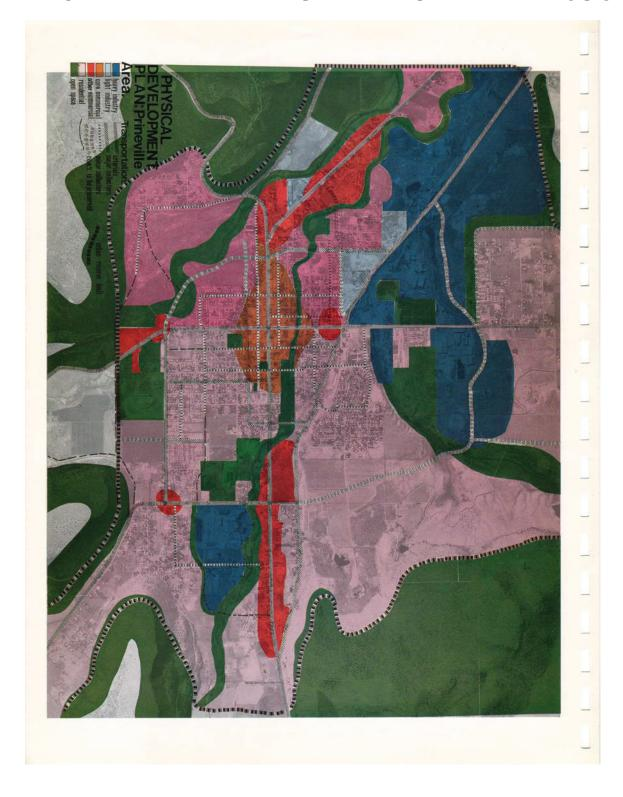
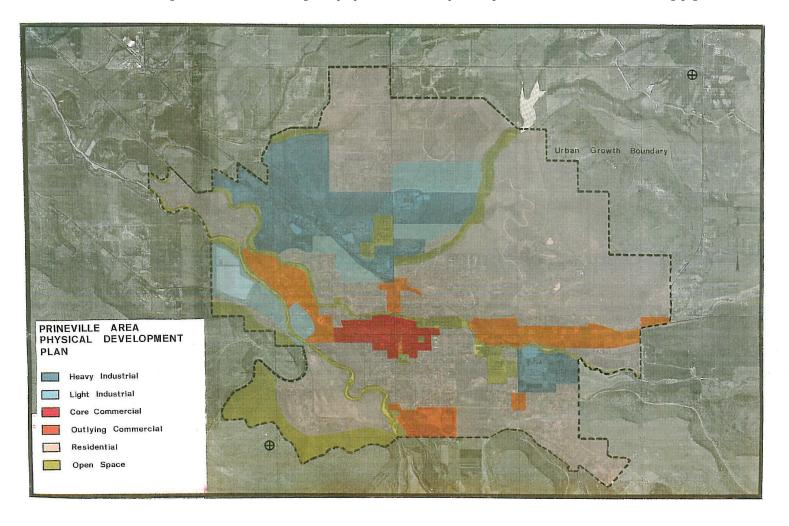


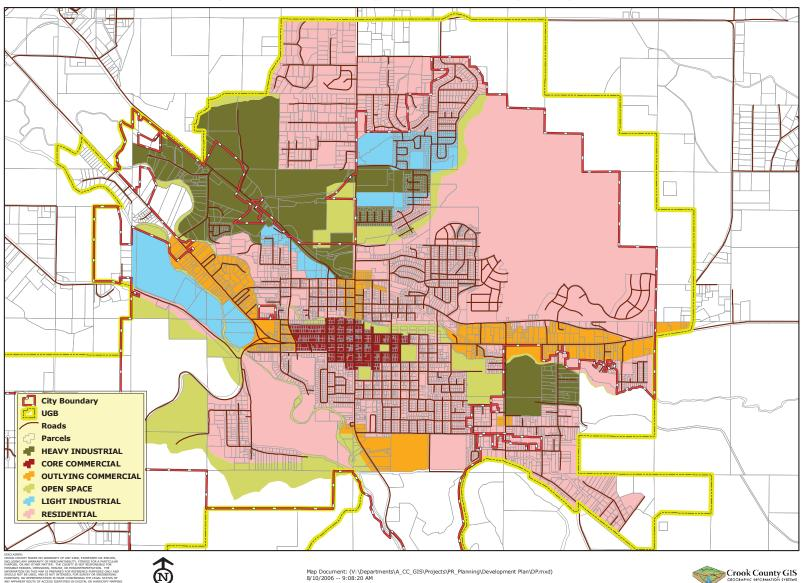
This map was adopted in November 1978 and was superseded by ordinance on April 5th 1984 by the new Prineville Development Plan Map on the following page.



This map was adopted on April 5th 1984 as the new Prineville Physical Development Plan, superseding the previous map from November 1978. The drawing below was converted digitally by the Crook County GIS Dept. and is shown on the following page.



## Prineville - Physical Development Plan (Adopted 04/05/1984)





## Prineville - Physical Development Plan (Adopted 04/05/1984)

